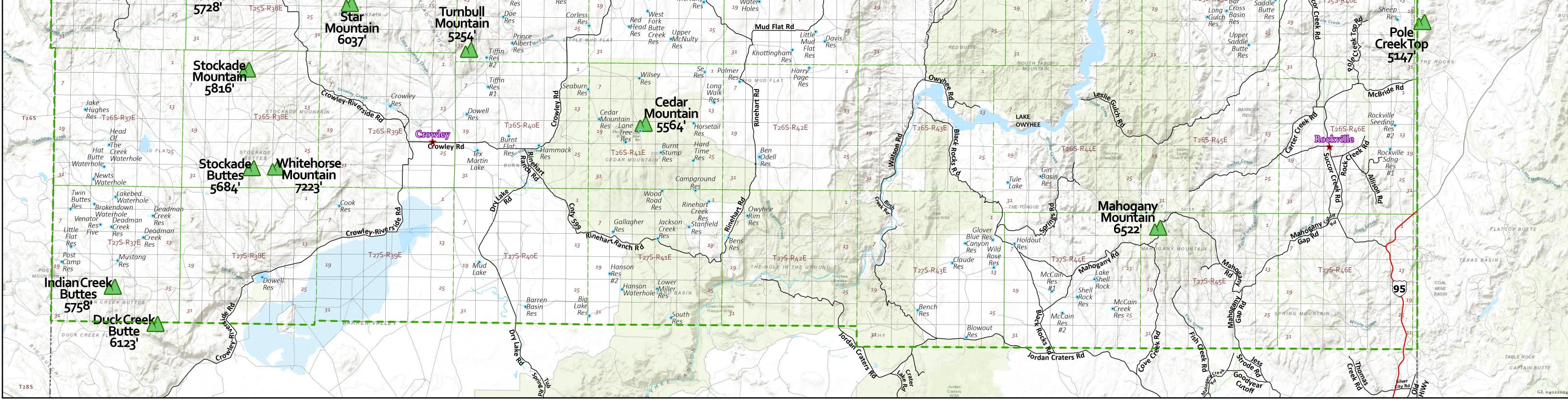
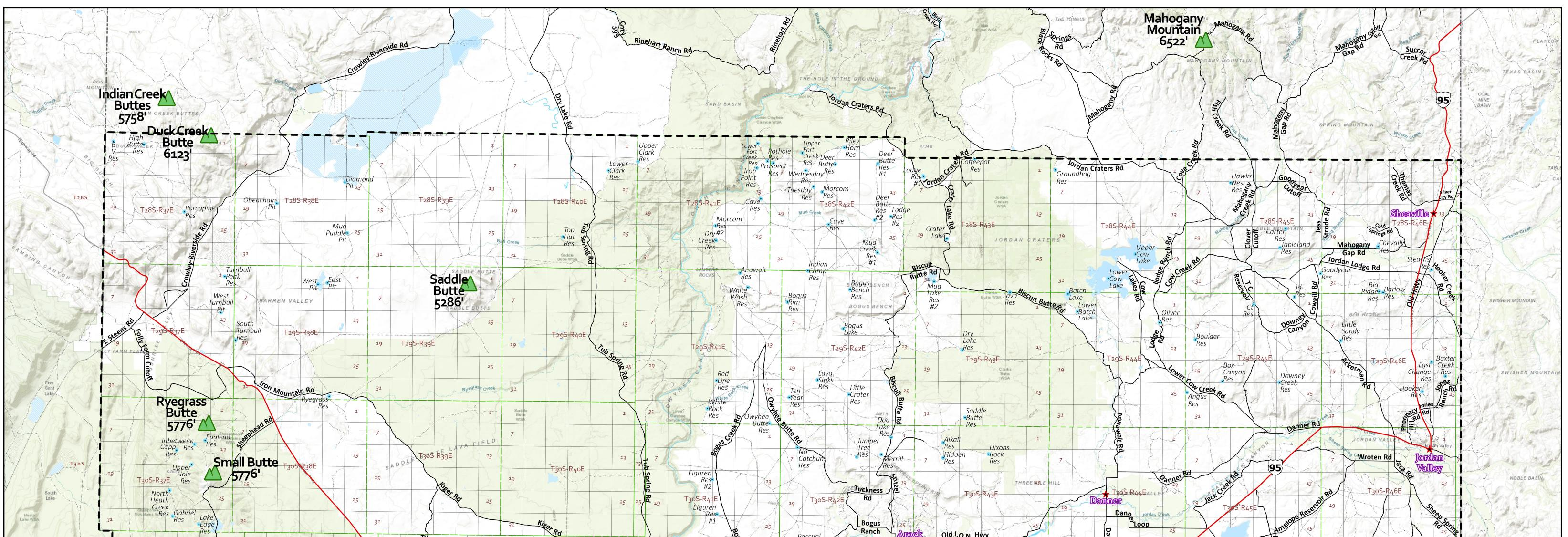


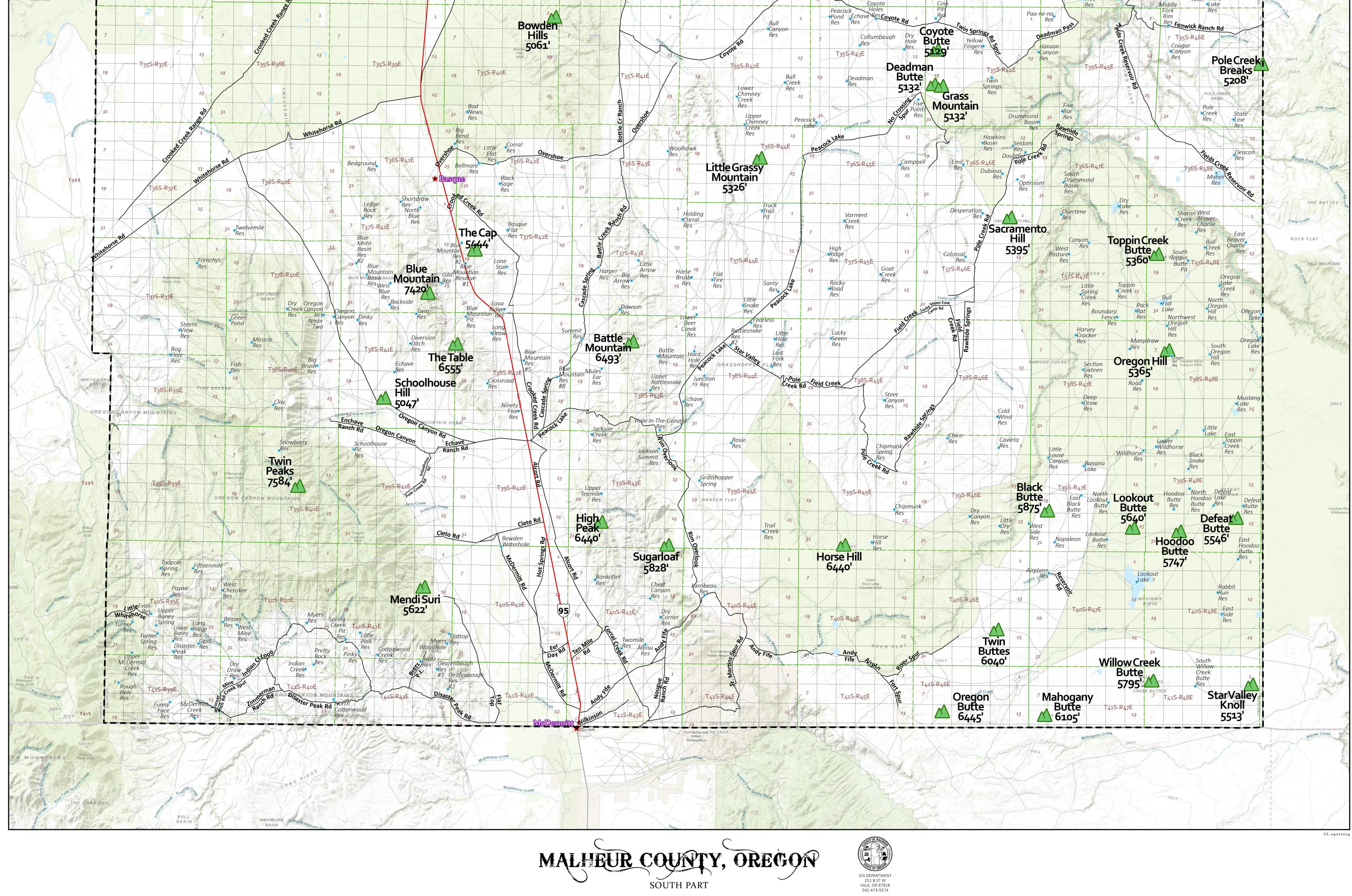
AREY TABLES Total and a construction of the	Res Schol Res Schol Res 13 Swale Res 13 Wale Res 14 Wale R
5513 Antelope Upper Creek Canyon Claim 31 Res Bridge Res #2 Canyon Claim 31 Res 1 Res Creek Upper Creek Upper Res #2 Canyon Claim 31 Res 1 Res Res Herein Res Herein Res Herein 1 New New Buill Res Buill 1 Buill 1 1 New Place Creek Creek Creek Allen 1 Little Res Pond Res Allen	minor Lower Deacon S ar list Deacon S ar list Deacon Deacon S ar list Deacon Deac
7 Lake Selle Meeker 7 Lake Selle Meeker 7 Bed Gap Mountain 7 Table Prail Waterhole Res Res T225-R38E Bull Top Vuniper 13 T225-R38E Bull Top T225-R37E Basin Res Res Fenton Gar 19 Williams Res 19 Falt	Provide Res Provide Res Provide Res Deep Res Provide Res Provide Res <thprovide res<="" th=""> <thprovide res<="" th=""> <thprovide< th=""></thprovide<></thprovide></thprovide>
Selle Gap Res Selle Warm S Rese Warm Springs	Image: Product of the source of the sourc
Res Res Riverside Res H1 Res Big Res Big Res Curve Res Curve Res Curve Res Curve Res Curve Res Curve	Res He hurley of Basin Res Hurley South Res Long Action Res Corral Res Corra
Per Rol Per Res Parks Juniper Mosquito Mountain Turner Res 25 Canyon Barber Res Turner Res Meadow Res 25 Juniper Res Easterday Juniper Res Easterday Juniper Res Easterday Juniper Res Easterday Res Materhole Res	13 Slim And T235-R39E Speed Res 13 Res T235-R45E Speed Res 19 T235-R41E Res 19
7 Granite Creek Rd 7 Duck Res Cition Creek sur	Res Brass 1 Res Brass 1 Res Station Res
T24SK MOUNTAIN 19 19 19 19 19 19 19 19 19 19	124S-R43E Creek Juniper 13 19 N The T24S-R45E Hole T24S-R42E
McEwen Res Visher Res New Visher 7 Cree Visher Res 7 Res 7 Res 000 Buttes	Stateline Res 25 000 Copeland Antelope Swale Res 1 Copeland Antelope Res 1 Cop
The Heart ad	Z Star Creek Res 1255-R42E 13 15 15 15 15 15 15 15 15 15 15







31 T30.5S-R37E 31 T30.5S-R38E	31 T30.5S-R39E 31 T30.5S-R40E	31 Betts Res 31 Res 31	A TOCK Old !.O.N. Hwy	31 ANTEL OPE	
Creek Res	1 1 1 1 1 1 1 1 1 1 1 1 1 1 1 1 1 1 1		kes Res p	1 Antelope Res Cantor	To punctope Cleak
7 T31S-R37E 7 Antelope	Sneepnead 7 Palomino Creek		Creek R	7 Rock 7 Creek _{ock Cree}	ULEN PI Rd T31S-R46E 7
EPSHEAD MOUNTAIN 319 467 40 19 19	13 Res T31S-R39E 13 Store T31S-R40E	23 T315-R41E	J 325 R42E	13 Figuren Di T31S-R44E T31S-R45EID	¹³ Round ¹³ Round ¹³ 1 ³
25 19 Red 25 Corner Line Res Res		19 Ro Rome 19	19 Little	Eiguren Res 19 Noon Rim Res Swisher	Peak 5820' Peak 5820' Peak 6121' 25
Table Wildcat Res Mountain Bobcat 31 Res Wildcat	25 5292 ff. PALOMINO HILL Stockpile 78 31 31 31	25	25 PrArrie Res Monument 2. Res Monument 2.	Res 25	25 6121 25
Table Mountain WSA 31 Spring 31 Spring 31 Spring 31 Spring 31 Spring 31 Spring 31 Spring 31 Stoddart Res 31 Stoddart Arrowhead Stoddart Arrowhead Stoddart Stoddart Arrowhead Spring Spri	Two Res 31 Two Res 31 Day Res 8 Res 8 Re5 Re5 Re5 Re5 Re5 Re5 Re5 Re5 Re5	31 Crooked	31 Bretwel Res Pinto	· · · · · · · · · · · · · · · · · · ·	31 Red Hill
Forks Res Steel 1	Ridge		1 Horse Res	1 4845 ft Res Cluch Seeding	5247 1 1
7 Res 7 Wildcar anyon Wildcar anyon Wildcar	BIG BASIN			West Jack Toose	Creek Diversion R45E Res Res Res Res Res Res Res Res Res Res
T325 T325-R37E 13 Hub Res T325-R37E T325-R38E	T32S-R39E T32S-R40E	T32S-R41E	T32S-R42E 13 T32S-R43E	Plate au Res. 20 13 Arritola place T32S-R44E 13 Black El B Butte Butte	13 5228 Satt
1325 1325 R37E T325 R38E	25 25 CLE	25 well 25 19	Scott Res 19 Grassy Mountain Dead Horse Bes	Arritola 19 Lambing Camp Deary Res	19 ASTRO T32S-R46E
25	25 31 Drought creek 31 Dry	Creek Rd 31 Styleet	25 25 Spur	Rim 25 1000 R CREEK VEE Res 25 Rock Creek Subso	25 PI Rd Creek E
anter 31 31 31	1 95 <u>Gilbert</u> Ranch Rd	1 31	31 Indian Fort	Dead Horse ³¹ Butte Res Res Hon Crock	Place Rd 31 Sheep Rd 9 Place Rd Corta
5026 ft	1 Bo Anderson	7 Rockt	ouse 1 Fort Res INDIAN FOR	1 Big Res	aca 1 Coyote Res 1 Resort 7 Res 7
	Rés Tiger Spur Rd 13 Tiger Spur Tiger Spur Tiger Spur Tiger Spur		Blevens Beens Beens Beens Beens Beens Beens Beens Beens Beens Beens Beens Blev	Skull	RM BASTR Lakes Gec Colore Charles Gec Colore Charles Gec Colore Charles Gec Colore Charles Gec Colore Gec Colo
T33S-R37E T33S-R38E	13 19 Wildgeat Steek Bone Cre	19 T33S-R41E 19 19	T33S-R42E	Lake T33S-R1 Res Figuren Res 19 Figuren Res 19	se Juniper Point Res Luciper
25	25 31	25	25 25 Res	ater 19 T33S-R44E Eiguren 19 Indian le Upper Solution Short Indian 25 Res Short Canyon Res	Seldom Res 25 Mud 5281'
31 31	31 32 32 31 T33.5S-R39E 32 T33.5S-R40E	31 31 31	Corbin Creek	31 A Res 31 Res 100	aquin es Trail Res 31 Creek Res Res
	BLACK HILLS	1	T	¹ Grassy Rock Res Mountain Res 1 Mountain Res	Whitehorse Brewster Butte Whitehorse Res 1
	T T T	ED HILLS 7	Long Crows Water Holes 7	5445' Loveland Wh	itehorse 5051'
T34S T34S-R37E 13 T34S-R38E	13 Alvord Desert WSA T34S-R39E T34S-R39E	T34S-R41E 23	Paa nena-d 13 T34S-R42E Res T34S-R43E	13 13 13 13 13 13 13 13 13 13	Whitehorse Long Res 13 Division Res T34S-R46E
T34S T34S-R37E T34S-R38E T34S-R38E	19 19 T.34S-R40E	19 19	19 Garlow Mowse Butte Mustang Trap Res Water	Res Totupine T34S-R 19 Res T34S-R44E Mouse	45E Res Long Fence 12 Cherry #2 Canyon Res 19 Little Creek Res Groundhog Res
	25 25	25 25	Res Hole 25 Deadman Dry Creek	-25 Trap Butte 5038'	#1 North Res Three 25 Fork Forks Forks Forks Fork
rd WISA 31 31 31	31 31	31	BUTTE Coyote Rd Hole	3 ¹ uuli Lone	Res Res Owyhee 31 River Mule



SOUTH PART